INITIAL RECEIPT

United States Department of the Interior Bureau of Land Management DIV OF LANDS, MINRLS & ENERGY	Receipt
ONE N CENTRAL AVE PHOENIX, AZ 85004 -4427 Phone: 602-417-9200	No: 4838388
Transaction #: 4966456 Date of Transaction: 11/17/2020	
CUSTOMER:	
LLEOM MERCER PO BOX 464	
WELLTON,AZ 85356-0464 US	

LINE #	QTY	DESCRIPTION	REMARKS	UNIT PRICE	TOTAL
1	1.00	LOCATABLE MINERALS / MINING CLAIMS- NEW,UNADJUD, ONE OR MORE AUTH NOS / NEW MINING CLAIM PROCESSING FEE CASES: AMC461793/\$20.00		- n/a -	20.00
2	1.00	LOCATABLE MINERALS / MINING CLAIMS- NEW,UNADJUD, ONE OR MORE AUTH NOS / NEW MINING CLAIMS LOCATION FEE CASES: AMC461793/\$40.00		- n/a -	40.00
3		LOCATABLE MINERALS / MINING CLAIMS- NEW,UNADJUD, ONE OR MORE AUTH NOS / NEW MINING CLAIMS MAINTENANCE FEE CASES: AMC461793/\$165.00		- n/a -	165.00
TOTAL: \$225.00					

		PAYMENT INFORMATIC	DN
NOTE:	Items will appear on	credit card statement as "Bureau o	f Land Mgmt CO".
1	AMOUNT:	225.00	POSTMARKED: N/A
	TYPE:	CREDIT CARD	RECEIVED: 11/17/2020
	NAME:	MERCER, LLEOM PO BOX 464 WELLTON AZ 85356-0464 US	-
		XXXXXXXXXXX7142	AUTH CODE: 280506
	NAME ON CARD:	LLEOM MERCER	PNTERE
	SIGNATURE:		NOV 2 0 2020
			mo mo

Receipt

REMARKS

This receipt was generated by the automated BLM Collections and Billing System and is a paper representation of a portion of the official electronic record contained therein.

0525 0 5 1

https://ilmocop0ap933.blm.doi.net/cgibin/cbsp/zorder

CORRESPONDENCE

TRANSFERS

MAINTENANCE FEES WAIVERS POL/NOI

MISCELLANEOUS



When Recorded Mail To:

LLEOM MERCER PO BOX 464 WELLTON, AZ 85356 2020-26776 MINING CLAIM 09/08/2020 12:45:32 PM Pages: 3 Fees: \$30.00 Requested By:LLEOM MERCER Recorded By: aavila Robyn Stallworth Pouquette County Recorder, YUMA County AZ

an in an a that, and a station a task that have been as in the

DOCUMENT TITLE

MINING CLAIM

DO NOT REMOVE This is part of the official document BLM AZ STATE OFFICE

LOCATION NOTICES AMENDMENTS STATUS SHEET GEO REPORT/MTP

Data Entered: 11 20 2010 700	MTP Checked By:
14,702	GEO Checked By: you the
EAD SERIAL NUMBER: AMC 461793	thru AMC
UMBER OF CLAIMS & TYPE:	CHARGES:
LODE	Processing Fee @ \$20 = \$
PLACER	Location Fee @ \$40 = \$ 40
ASSOCIATION PLACER	Mainténance Fee @ \$165 = _\$ //65
MILL SITE	Add'l Maint Fee for Assoc Placer = \$
TUNNEL SITE	SUBTOTAL \$
OTAL ACREAGE: Per Claim	Other Fees \$
(Placer Only)	Other Fees \$
NUMBER OF LOCATORS:	TOTAL \$ 225
COMMENTS/STATUS: VOID [] PARTIALLY VOID	[] PVT MINERALS [] WITHDRAWN LANDS []
	물건 것 같은 것 같아. 이는 것 같아. 이는 것 같아. 이는 것 같아. 이는 것 같아. 지난 것 같아. 지난 것 같아. 이는 것 같아.
[] Claimant acknowledges that portions of the following	a claim(s) site(s) may be void or voidable.


2020-2076 MC 09/08/2020 12:45:32 PM Page 2 of 3

AMC461793

- 物

LOCATION NOTICE FOR LODE MINING CLAIM		꾿	2020	Ě
Amendment BLM Serial #	BLM	R	8	RD
NOTICE IS HEREBY GIVEN that the Golden Harp	Date	XX	LI AON	30
lode mining claim has been located	Stamp	P		AN
by LLEOM MERCER whose current malling		ARIZ	Þ	00
address is PO Box 464		0	gipanin gipanin 9.7	H
(Nellton AZ 85350	100 m	Barnan and B	w.	Barren Ferrer
The general course of this claim is West to East	and it is situated in	yuma		
County, Arizona. This claim is 1500 feet in length and 6	oO feet in w	idth.	1-	
70.66 Total Claim Acreage. This claim runs from the location mo	nument on which this	location notic	e	
is posted on the centerline of the claim approximately 300 feet	in a West direct	ion to the 🔟	5290	
end line and 1200 feet in a East direction to the East	and line. This	claim is marke	ed by six	
monuments, one at each corner and one at the center of each end lin	ne of the claim.			
The location monument on which this notice is posted is situated within $\underline{SouthRange 13}$, \underline{W} , Gila Salt River Base and Meridian, Ar				
of the following quarter section(s), section(s), Township(s) and Range			A	
NW 14 of section & T4c RIJW				
Gila Salt River Base and Meridian, Arizona.				
The locality of this claim with reference to some natural object or perm	anent monument and	additional info	ormation	
(if any) concerning its locality are as follows: Monument is local	Lad South Zo	Ilminutes	38	
seronds east. A distance of 2267 feet From	permanet Ma	noment he	cate	
at corner NE SEC. 7 TUS RIZES The above	Constraint Sector Sector Sector Sector		17. S. S. S.	
DATED AND POSTED on the ground this 15th day of Seg	tember, 20 20.			
Print Name(s) LLEOM MERCER	ORAMA	Y MERC	ER	
Signature(s)	and	Den		
Cart -	17		MCF100 Oct 2018	

This form is available from the Arizona Geological Survey and may be reproduced.



STATES OF AMERICA }

COUNTY OF YUMA }

COUNTY

TEOFARIA

B

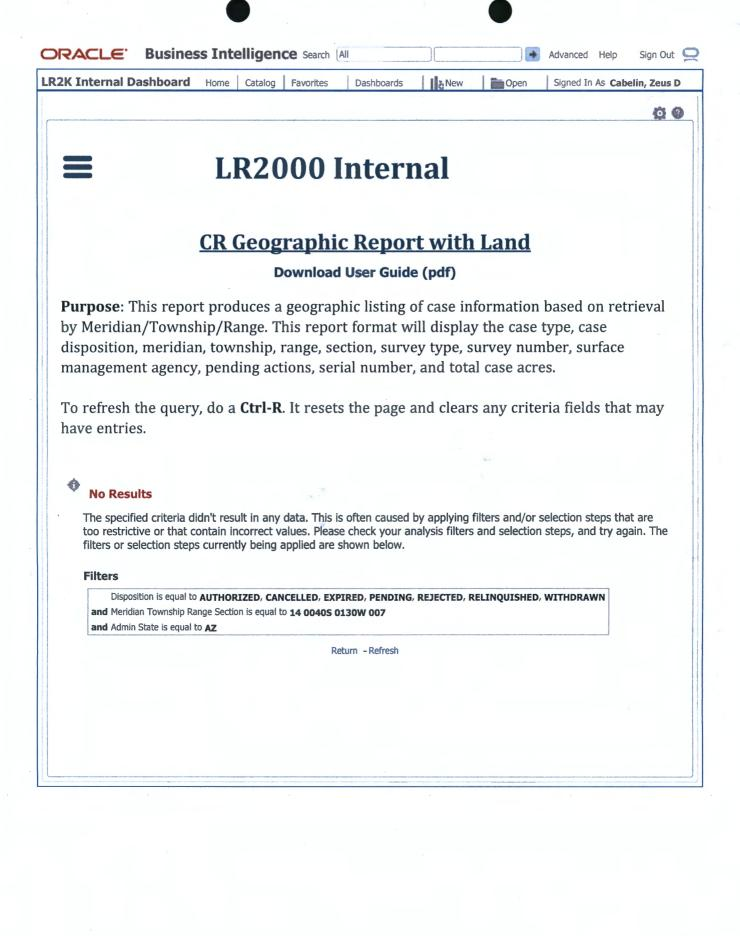
I, Robyn Stallworth Pouquette, Recorder in and for the County of Yuma, State of Arizona, do hereby certify that the attached and foregoing is a full, true and correct copy of MINING CLAIM as recorded; as 2020-26776, Records of

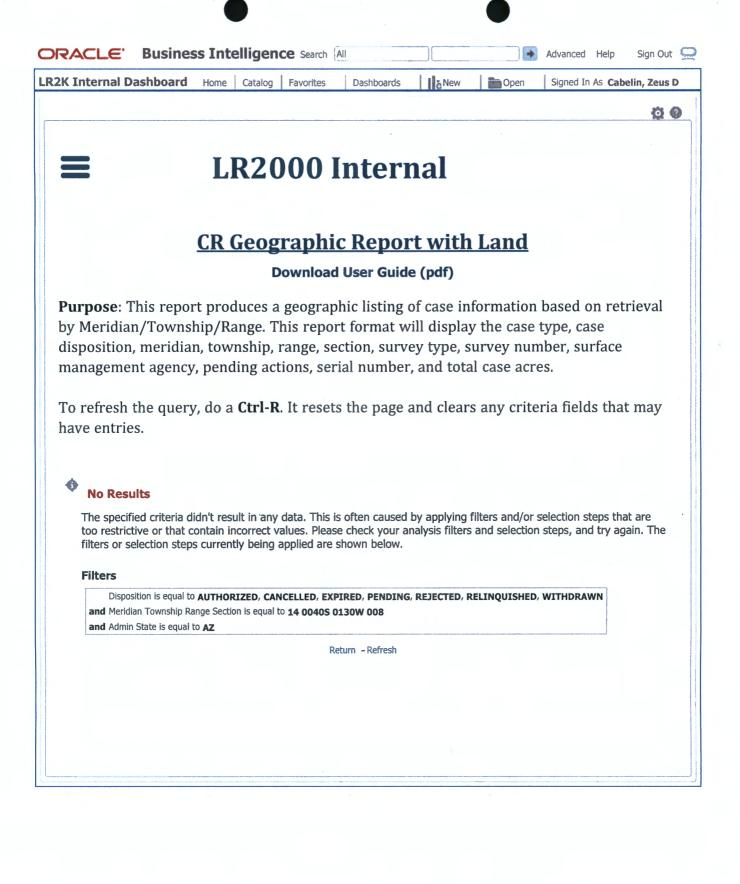
Yuma County, Arizona.

In Witness Whereof, I have hereuixto set my hand and official seal this 10th day of November, A.D., 2020

omerco

BLM AZ STATE OFFICE RECEIVED





TOWNSHIP 4 SOUTH RANGE 13 WEST OF THE GILA AND SALT RIVER MERIDIAN, ARIZONA

2

PHX 080008 QCD Recen SG 1/25/1927

11

14

23

26

247 D/C

35

243 0/C _____

1

12

13

24

25

36

PHIX 077274 QCD Recen

SG 1/25/1927

3

3

10

15

22

27

24J 0/C

34

YUMA COUNTY

1 30.39 13 38.97 12 38.95 13 38.23 14 38.94 13 38.98 12 40.02 11 40.06 14 40.06 13 40.07 12 38.97 13 38.92 14 38.92 13 38.95 12 40.02 11 40.08 14 40.06 13 40.06 12 40.04 11 40.01 14 40.00 13 40.00 13 40.00 13 40.00 14 4

4

9

16

PHU: 080009 QCD Recon All Min

-21-

28

1 260 D/C

1

STATUS OF PUBLIC DOMAIN LAND AND MINERAL TITLES

INDEX	TO	SE	GREGA	TED TRACTS
RESURVEY			ORIGIN/	AL SURVEY
TRACT NO	Ť	R	SEC	SUBDIVISION
	-	-		
	_		\rightarrow	

IDENTIFIED LANDS WITHDRAWN FOR CLASSIFICA	1000
VERALS, WATER AND/OR OTHER PUBLIC PURPL	1323,
FER TO INDEX OF MISCELLANEOUS DOCUMENTS	č
nzing Dist No 2	
any por no a	
	-
· · · · · · · · · · · · · · · · · · ·	
·····	
	_
	_

5 39.44

6 38.48

7 39.52 ~~

2 30.62

3 38.68 ~ 4 39.73 -1 30.79 + 2 38.65 -3 39.91 -

4 38.97

2 40.07

3 40.11

4 40.16

2 40.15

3 40.13

4 40.11

2 40.06

3 40.04

4 40.01

6

7

18

19

30

31

_ _ _

5

8

17

20

29

32 33 PHX 077274 QCD Recen 56 1/25/1927

33'01'41"N 113'32'49"W

Lat

Long

GSR Mer CURRENT TO JK T____4 S ACAD 8-30-2011 R 13 W

SCALE in chains 10 5 0 10 20 30 -----

INAMEND STATEADHT This piet is the Buracu's Record of Tillia, cord should be used only as a grayed display of the township survey dat. Records herein da not reflect. Utils shanges which may hore steam field in the object of the state of the state of the state Refer to the coupling survey in the reflect acress thermal